

TOUR OF SAN MARTIN AREA

Wednesday, January 9, 2007

1:00 p.m.

San Martin Lions Club Hall 12415 Murphy Avenue, San Martin, CA 95046

AGENDA

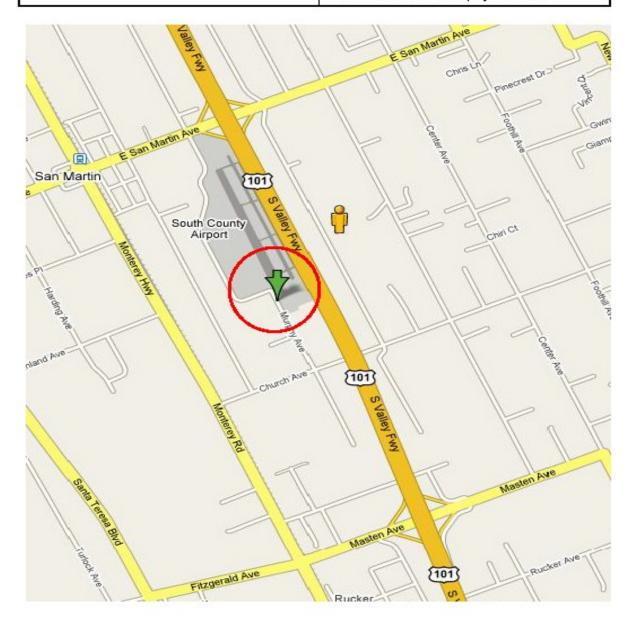
- 1:00 p.m. BRIEF ORIENTATION
- 1:20 p.m. START OF TOUR / DEPART FROM LIONS CLUB HALL
- 3:15 p.m. END OF TOUR / RETURN TO LIONS CLUB HALL

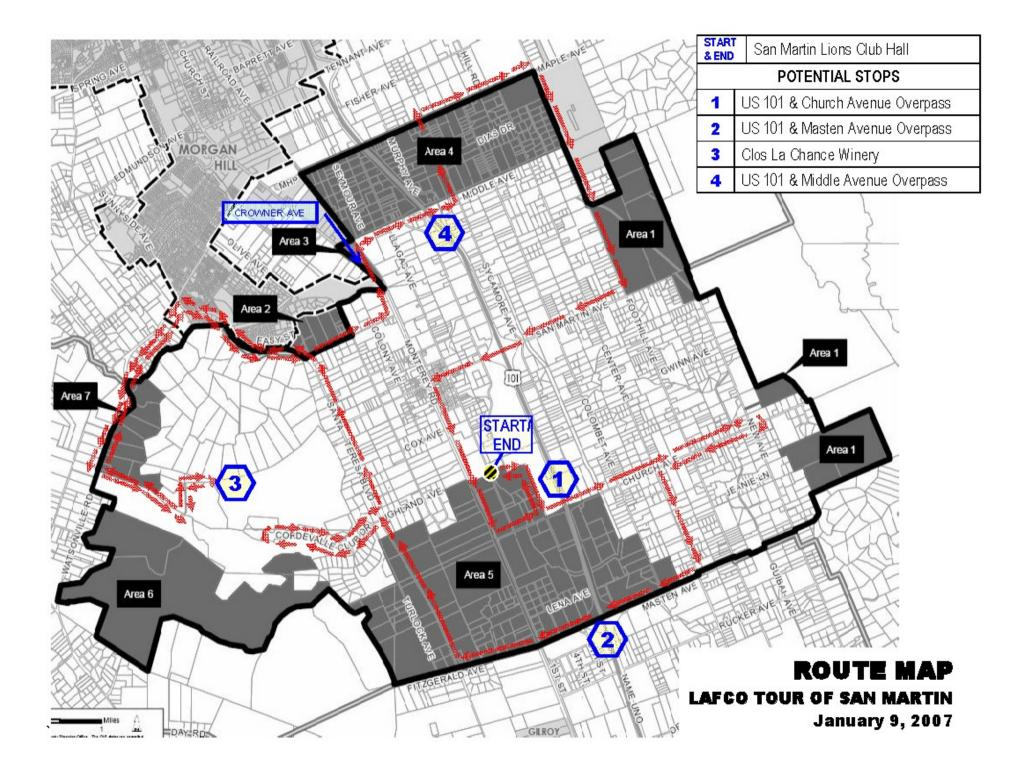
NOTE: Transportation will be provided to LAFCO Commissioners. Other participants should plan their own transportation. If you plan to attend the tour, please contact Emmanuel Abello, LAFCO Clerk, by Friday, January 4, 2007 at (408) 299-6415 or email at emmanuel.abello@ceo.sccgov.org. More information on the tour sites and route will be provided on the LAFCO website at www.santaclara.lafco.ca.gov.

SAN MARTIN LIONS' CLUB HALL

12415 Murphy Avenue, San Martin, CA 95046

FROM SAN JOSE (101 SOUTH)	FROM GILROY (101 NORTH)
Take San Martin Avenue Exit	Take Masten Avenue Exit
Left at Murphy Avenue	Left at Monterey Highway
END at 12415 Murphy Avenue	Right at Church Avenue
	Left at Murphy Avenue
	END at 12415 Murphy Avenue

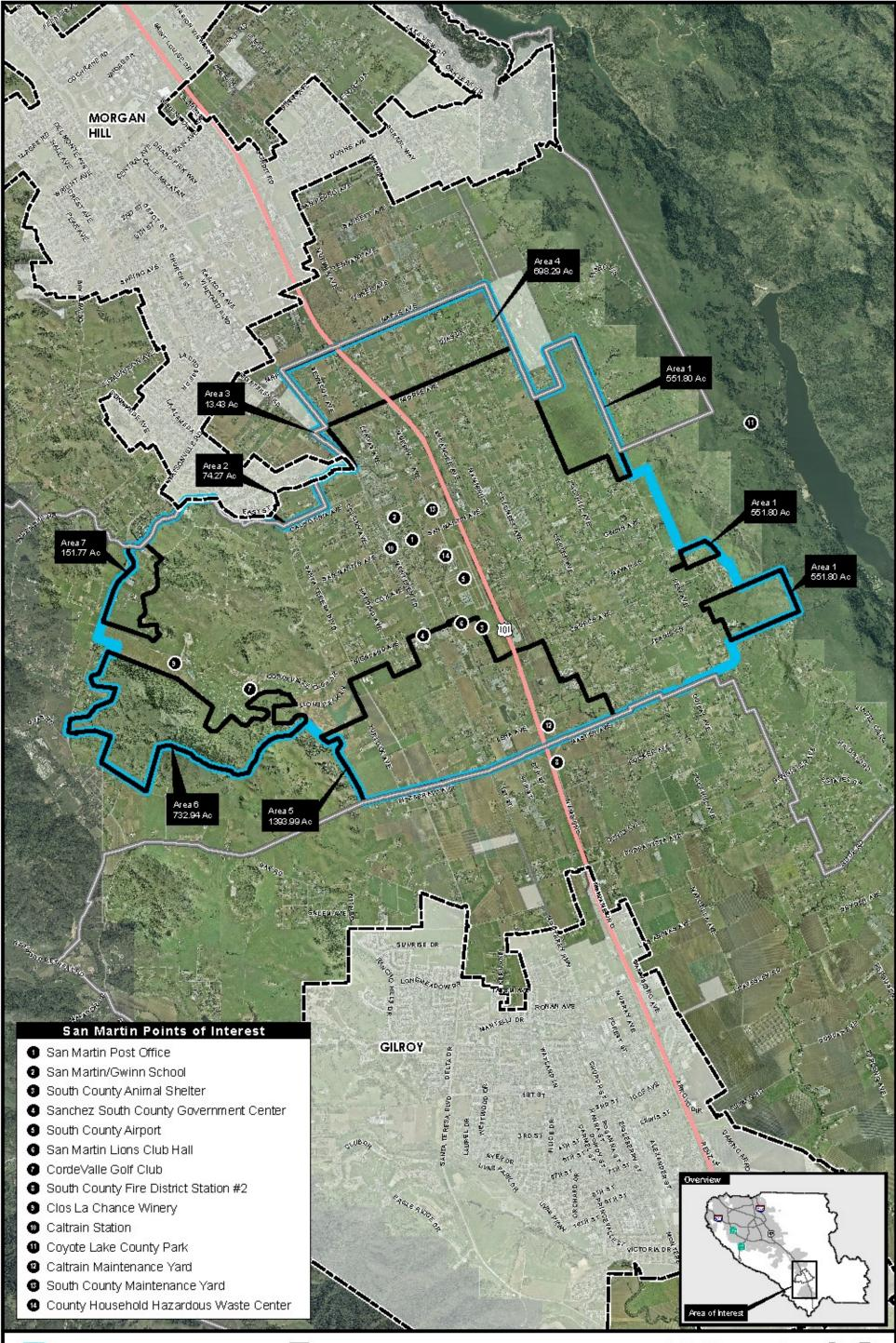




LAFCO TOUR OF SAN MARTIN TURN-BY-TURN GUIDE

- 1. START SOUTHWARD on MURPHY AVENUE toward CHURCH AVENUE
- 2. Turn LEFT at CHURCH AVENUE and continue northeasterly toward HIGHWAY 101 OVERPASS
- 3. **POTENTIAL STOP #1** Highway 101 Church Avenue Overpass
- 4. Resume by driving northeasterly all the way to NEW AVENUE
- 5. At New Avenue, <u>safely maneuver</u> to return on Church Avenue and drive southwesterly to CENTER AVENUE
- 6. Turn LEFT at CENTER AVENUE and drive southeasterly to TOWARD MASTEN AVENUE
- 7. Turn LEFT at Masten Avenue and drive to HIGHWAY 101-MASTEN OVERPASS
- 8. **STOP #1** Highway 101-Masten Avenue Overpass
- 9. Resume by driving southeasterly on MASTEN AVENUE towards SANTA TERESA BLVD.
- 10. Turn RIGHT at Santa Teresa Blvd. and drive northeasterly to HIGHLAND AVENUE
- 11. Turn LEFT at Highland Avenue and continue toward CORDEVALLE GOLF CLUB
- 12. At Cordevalle Golf Club House, <u>safely turn back</u> to Highland Avenue toward SANTA TERESA BLVD.
- 13. Turn LEFT at WATSONVILLE ROAD and drive southwesterly toward HUMMINGBIRD LANE
- 14. Turn LEFT at Hummingbird Lane and drive to CLOS LA CHANCE WINERY
- 15. **STOP #2** Clos La Chance Winery, 1 Hummingbird Lane
- 16. Resume by driving out of HUMMINGBIRD LANE back to WATSONVILLE ROAD
- 17. Turn RIGHT on Watsonville Road and drive toward Santa TERESA BLVD.
- 18. Turn RIGHT on SANTA TERESA BLVD and drive southeasterly toward CALIFORNIA AVENUE
- 19. Turn LEFT at California Avenue and drive northeasterly toward MONTEREY ROAD
- 20. Turn LEFT at Monterey Road and drive northwesterly toward CROWNER ROAD
- 21. Turn RIGHT at Crowner Road and drive toward Middle Avenue
- 22. Turn RIGHT at MIDDLE AVENUE and drive to HIGHWAY 101-MIDDLE AVE OVERPASS
- 23. **STOP #3** Highway 101-Middle Avenue Overpass
- 24. Resume by driving northeasterly on Middle Avenue toward SYCAMORE AVENUE
- 25. Turn LEFT at Sycamore Avenue and drive toward MAPLE AVENUE
- 26. Turn RIGHT at Maple Avenue and drive toward FOOTHILL AVENUE
- 27. Turn RIGHT at Foothill Avenue and drive toward SAN MARTIN AVENUE
- 28. Turn RIGHT on San Martin Avenue and drive southwesterly toward MONTEREY ROAD
- 29. Turn LEFT on Monterey Road and drive toward CHURCH AVENUE
- 30. Turn LEFT on Church Avenue and drive towards MURPHY AVENUE
- 31. Turn LEFT on Murphy Avenue and drive back SAN MARTIN LION'S CLUB HALL

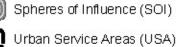
Potential Modifications to the Proposed San Martin Incorporation Boundary




San Martin Proposed Boundary

San Martin Potential Modification Area







Harris - School - Sch

